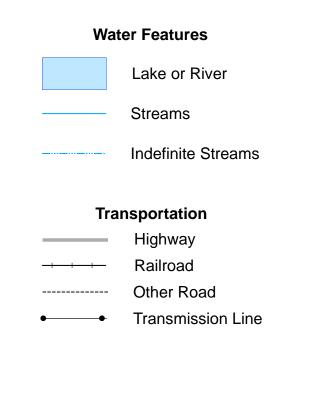


Areas Outside of FSP

Areas Outside of FSP



## There were no declared Fisheries Sensitive Watersheds, Lakeshore Management Zones or Wildlife Habitat Areas in effect within the area covered by this FSP as of May 1, 2011

## Data Source

Ungulate Winter Range spatial data downloaded from http://www.env.gov.bc.ca/ esd/distdata/ecosystems/frpa/Approved\_FRPR\_sec7\_WLPPR\_sec9\_Notices \_and\_Supporting\_Info/UWR/Timber\_Supply\_Areas/Lillooet\_TSA/Supporting\_Info/ GIS/ on June 10, 2011

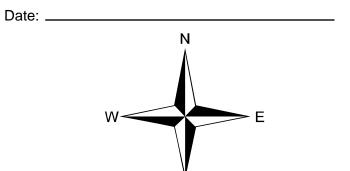
## Authorized Licencee Signature:

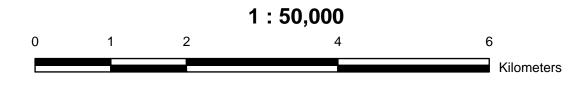
Harman Alec, Chair, XCFC Board

Date: \_\_\_\_\_

Authorized Licencee Signature, Plan Preparer

Herbert L. Hammond, Silva Ecosystem Consultants Ltd.





S

UTM 11 NAD 83 TRIM Base

D:\XAXCF\FSP\_Map3\_UWR.mxd Plotted August 15, 2011